


# National report Norway

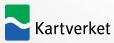
The Struve Geodetic Arc Coordinating Comittee meeting, Tallinn 2016






#### **General**

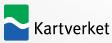
- Originally 15 points on the Arc in Norway
- 14 points still exist
- Four points on the WH list
  - Hammerfest
  - Lille Raipas
  - Lodiken
  - Bealjasvarri
- Representatives from the Struve Geodetic Arc have participated in the annual meetings organized by the association World Heritage Norway



#### **Information brochures**

- Available in Norwegian, English, German and French
- Approx. 15 000 copies printed annually





## The Meridian Monument in Hammerfest



 Has become a well known tourist attraction

 15 000 visitors in 2015, including cruise passengers and groups







## **Lille Raipas**

- In popular hiking area
- 50 min walk
- Parking lot and info boards
- Estimated 4 500 visitors in 2015





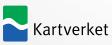


#### Lodiken

- 1 hr walk from nearest road
- Parking lot and Info boards
- Estimated 100 visitors in 2015

Beaskádas

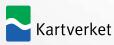




# Bealljásvárri/Muvravárri

- Parking lot with info boards
- 1 hr walk
- Estimated 100 visitors in 2015





## Management plan project

- Management plan project 2015-2016
- Funded by the Directorate for Cultural Heritage, municipalities, the county of Finnmark and the Norwegian Mapping Authority
- Full-time project manager Gerd J. Valen



### **Inspection of Struve points 2015**

- Condition of monuments
- Accessability
- Signposts
- Footpaths

Some repairs and improvements

recommended



