

New Environmental Planning Act In the Netherlands Role and added value of a cadastre

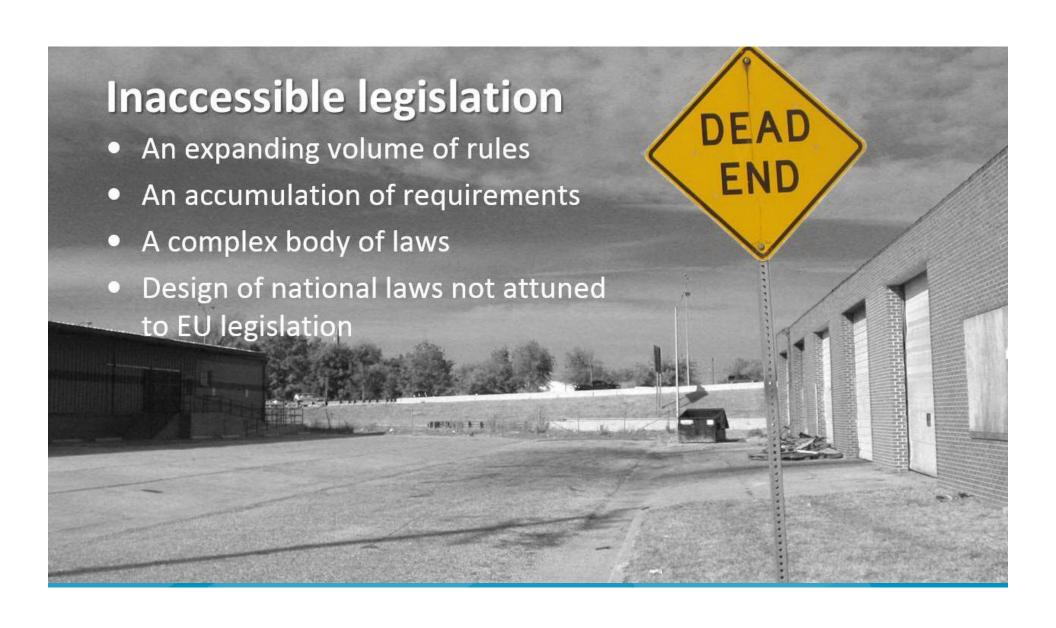
Joint PCC, Eurogeographics CLR-KEN and EULIS conference, Bratislava, November 18-19, 2016

Martin Salzmann

KADASTER.NL







Environmental Planning Act

- Create one new comprehensive Act
- Streamline and cut back secondary legislation
- Support and facilitate implementation on the ground (digitalisation)
- Promote good regulatory practices
- Feed back findings into EU legislation

Major Envisaged Improvements

- Predictable, understandable and easier to use rules and regulations
- 2. Integrated, comprehensive decision process for the physical environment.
- 3. Active and flexible approach allowing wider administrative considerations
- 4. Quicker and better decision making

Applicable and tuned to small and large projects

Resulting Effects

- User centered more focus on initiatives citizens, businesses
- Effective, transparent and efficient public sector all levels of government (national, provincial, municipalities, water boards)
- Sustainable physical environment

Environmental Planning Act is a digital Act (I)

- Information and streamlined processes are key!
 - for all parties involved
 - shared information position
- One stop shop for citizens and businesses
- Data/processes
 - interoperable
 - well defined and governed
 - related/linked to eGovernment

Environmental Planning Act is a digital Act (II)

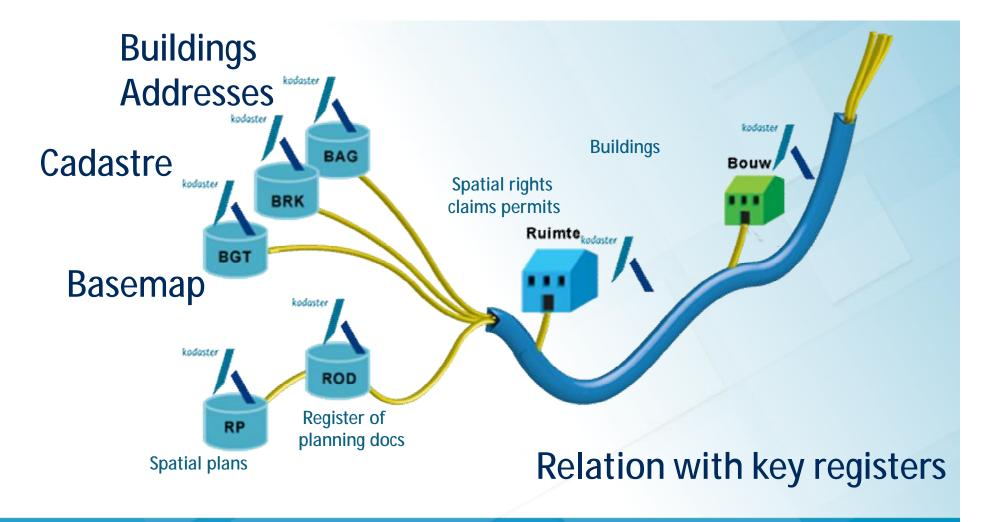
- Data related to
 - objects (e.g. buildings)
 - continuous fields (e.g. air, soil)
 - measurements (including the crowd; discrete, continuous)
- High requirements on data
 - Fit for purpose
 - Available
 - Uphold in court

Role of the Cadastre!?

- Registering (spatial) private and public rights
 - registers and registrations
- Link with eGovernment and Mapping
- User interaction

Not automatically an obvious partner!





Practical issues

New act also has a relation with the cadastral registration; new – wider - spectrum of legal spatial registration

cadastral registration

Register of planning documents

Pre-emptive rights
Expropriation decisions
Some authorizations

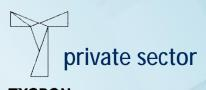


Environmental Permits

water boards



Part of a digital network!



TYGRON

Government publication office

municipalities











Rijksinstituut voor Volksgezondheid en Milieu Ministerie van Volksgezondheid, Welzijn en Sport

national agencies



K-O-O-P

Kennis- en Exploitatiecentrum Officiële Overheidspublicaties

Concluding remarks

- Cadastre plays an essential role in the digitization
- Cadastre is, however, not in the lead
- Environmental planning act also affects cadastral registration w.r.t. public law