

"220 Years at the Cutting Edge of Technology -

- The Bavarian Cadastre"

Dr.-Ing. Michael Stockwald michael.stockwald@stmfh.bayern.de PCC/EuroGeographics Webinar Munich, November 3 2020







Our Mission: Digitisation, High Speed Internet, Surveying, IT in Bavaria


Responsibility:

- Free State of Bavaria (Bayern): 70.550 km²
 (D: 357.000 km²)
- German Länder are responsible for official surveying and mapping in Germany
- Cooperation in the Working Committee of the Surveying Authorities of the Laender of the Federal Republic of Germany (AdV)





New name and new tasks since 2014: "Digitisation, High-Speed Internet, Surveying"







80.000 Cadastral Surveyings each year 51 Cadastral Offices in Bavaria

70550 km²

Total Area of Bavaria **2056 Communities**

depicted in cadastral sharpness

10,7 Mio. Cadastral Parcels

Value: ca. 500 Mrd. EUR

9 Mio. Buildings

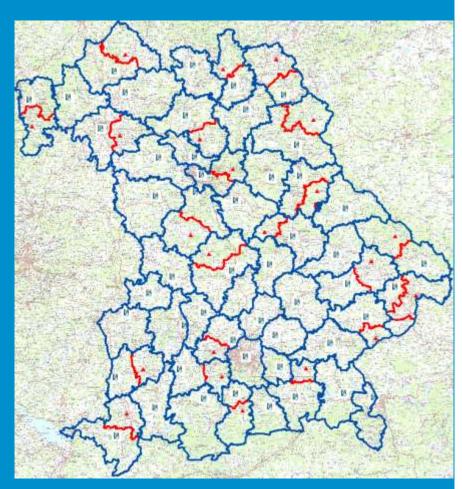
Value: ca. 1300 Mrd. EUR

51/73 Cadastral offices 3500 Employees



90.000 annual Cadastral Surveyings

High cost recovery and limitation to sovereign tasks





We try to meet our customer's needs





Decree of 27 January 1808: Foundation of the Tax Survey Commission

"...the map produced for land tax assessment must be suitable for all purposes of the state economy."

real estate tax was the main source of revenue for the State at that time









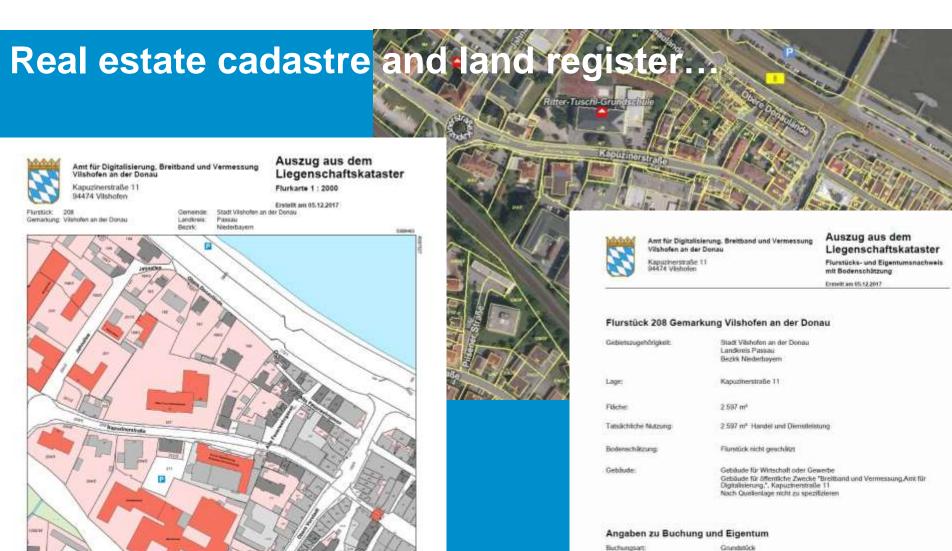
Measurement of the baseline Munich-Aufkirchen in 1801 (21,65 km) (Charles Rigobert Bonne)





Buchung:





Amtagericht (Grundbuchamt) Passau Dierstgebäude Heiliggeletgasse Grundbuchbezirk Vishofen Grundbuchtert 5475 Laufende Nummer 1





Up to date: 500 Surveying Teams in Action






The "seven" - Field jurors carry out the border demarcation







Multi-Purpose-Cadastre as SDI-Reference

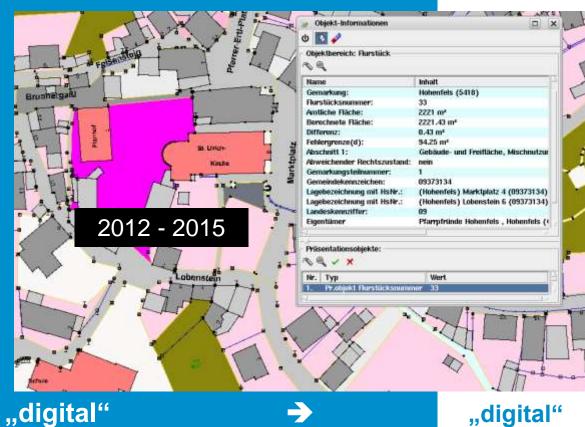






Why ALKIS? Digitisation is not enough...





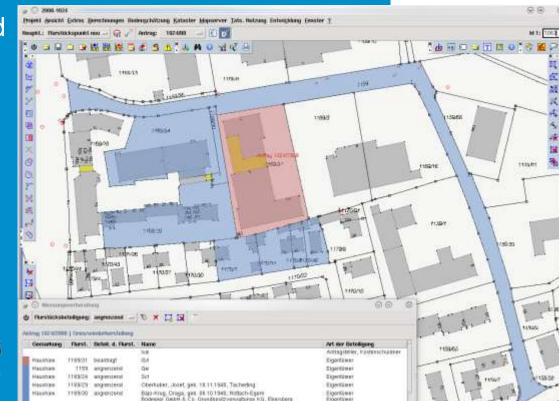


Amtliches Liegenschaftskataster- Informationssystem ALKIS

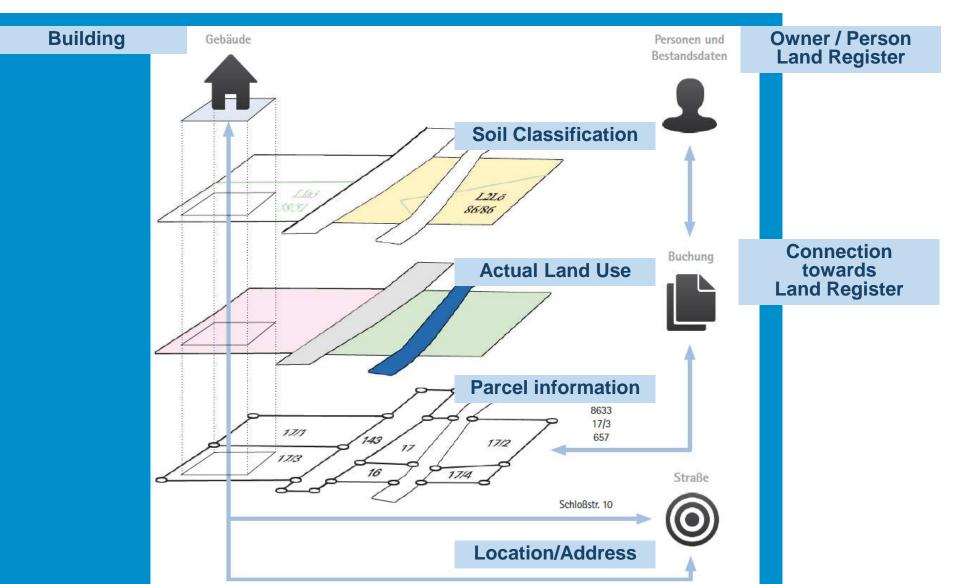
 Integrated modelling and data storage ("Book/Map")

- Germany-wide data standard
- Germany-wide consistent products and datasets
- New products,
- Improved quality
- Process orientation
- Common modelling schema (reference data/ cadastre/ topography)





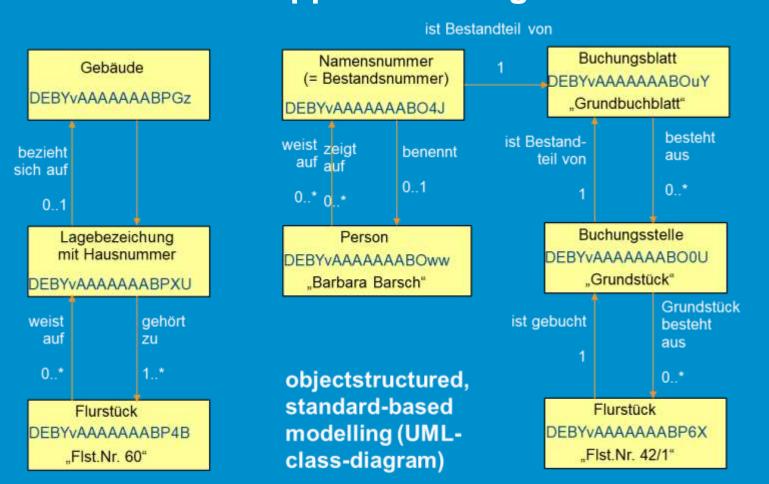






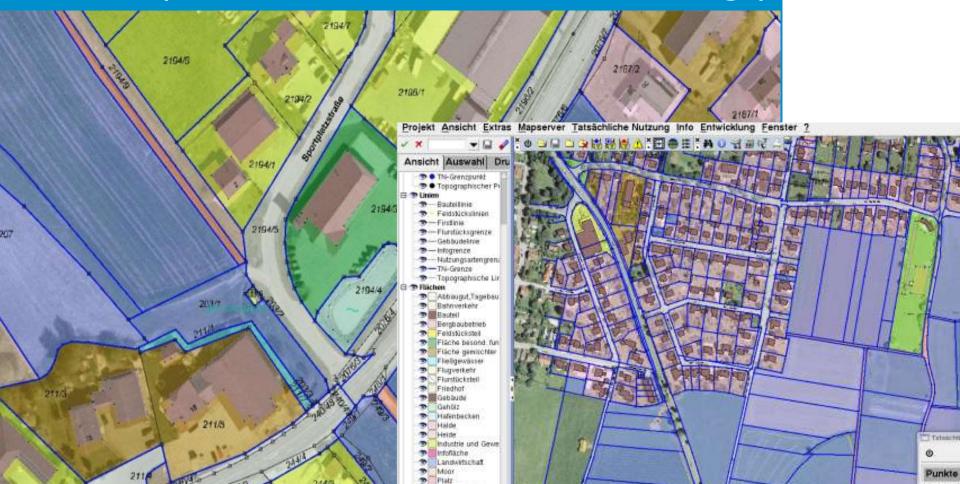


ALKIS is an "intelligent" data model: **Extract from the application diagram**





With ALKIS, we provide new products: Land use data ("Actual Use - Tatsächliche Nutzung")





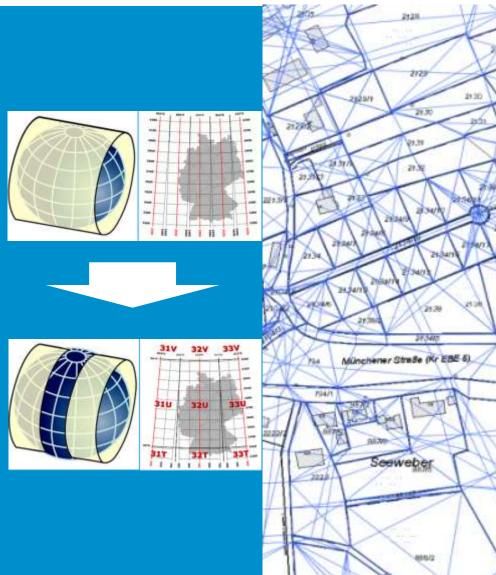
UTM-Conversion 2019/20

Nationwide decision (D):

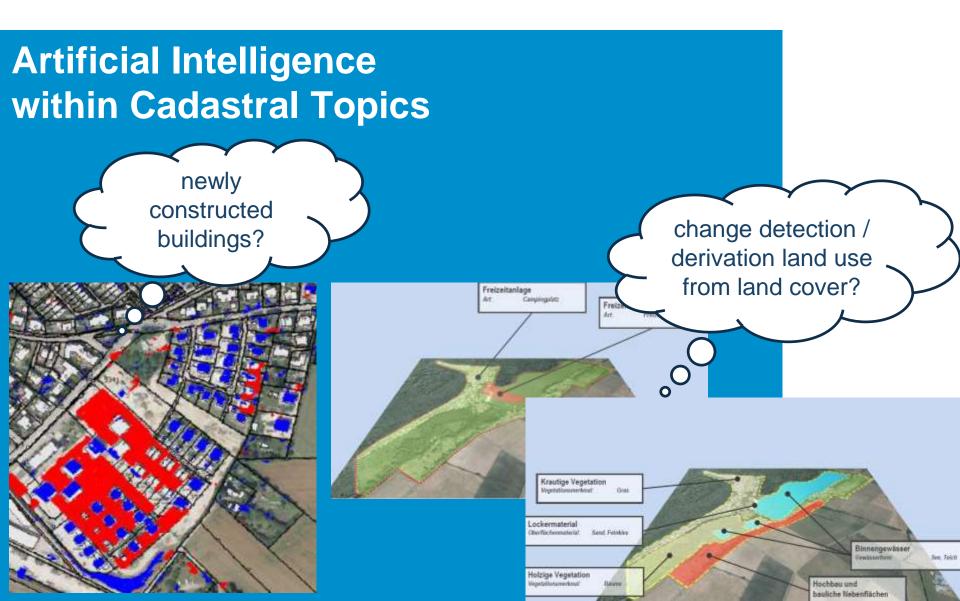
- Gauß-Krüger-Coordinates
- →Universal Transversal Mercator Projection (UTM)

Real Estate Cadastre:

- Least squares adjustment
- 10,7 Mio. cadastral parcels
- 8,6 Mio. Buildings









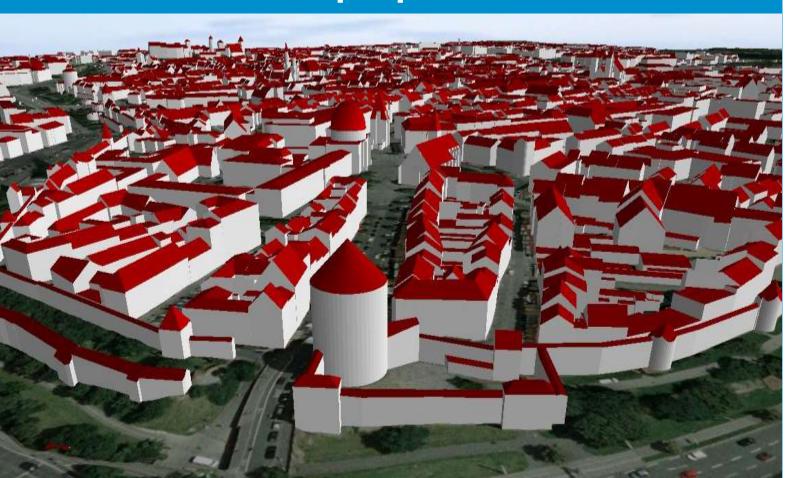
ALKIS is three-dimensional:

- 3D-capture und updating of buildings in ALKIS
- Building model LoD2 in Bavaria (2/3 already processed)
- LiDAR-data and field survey (updating)





Accurate 3D-building-information is used for...visualisation purposes





Accurate 3D-building-information is used for... the "Energy Turnaround"...





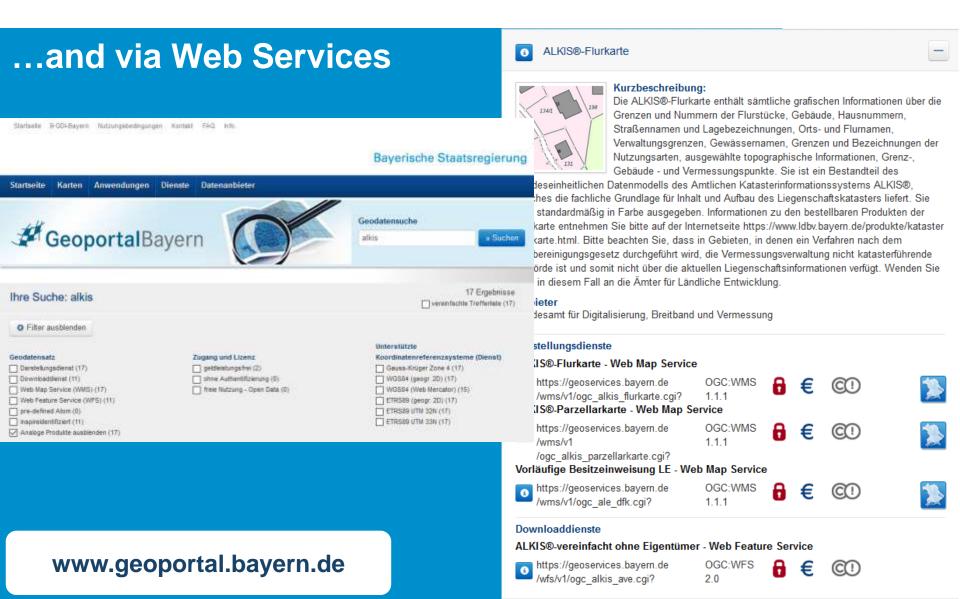


Much more high quality data are available... ... online and 24/7 with increasing demand



www.geodatenonline.de

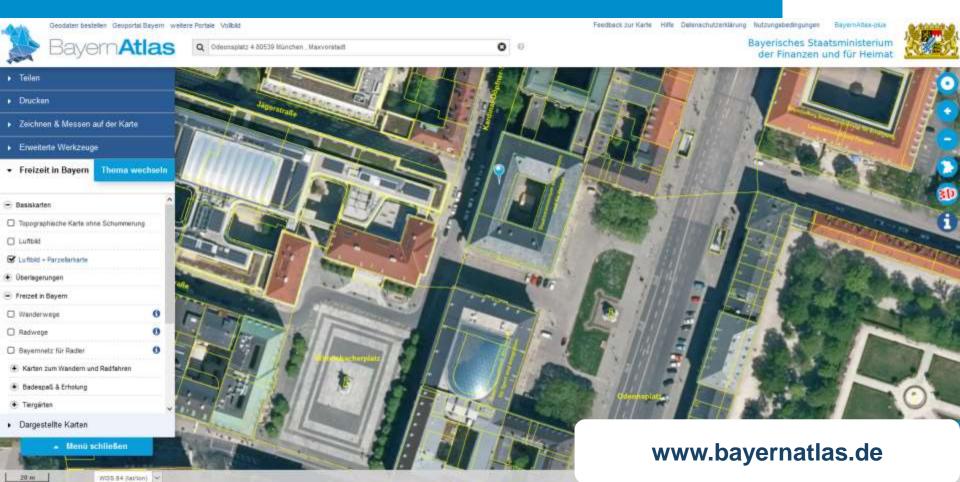




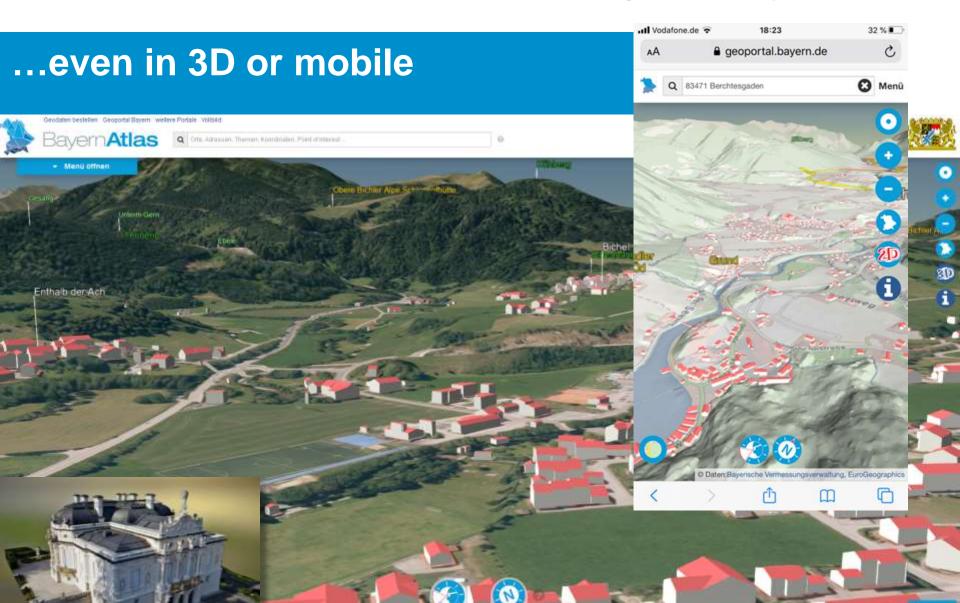




...or can be viewed by free viewingapplications: BayernAtlas...









And there's still a lot of work to do...

- provide actuality of our core geospatial products
- assist actual mega topics (egovernment, navigation, driving assistence, energy turnaround) by providing the requested data
- assist egovernment through digitising and georeferencing administrative information
- make finding and use of spatial data easier
- tell people about the available services
- get the local authorities on board the SDI
- fight free-of-charge mentality!





Vielen Dank für Ihre Aufmerksamkeit!

