

# A YEAR AFTER OPENING OUR DATA: EXPECTATIONS VS REALITY

Mr. Vents Priedoliņš Cadastre Development Manager

Riga, 2023

# 627 EMPLOYEES ALL OVER THE COUNTRY

Capital: Riga

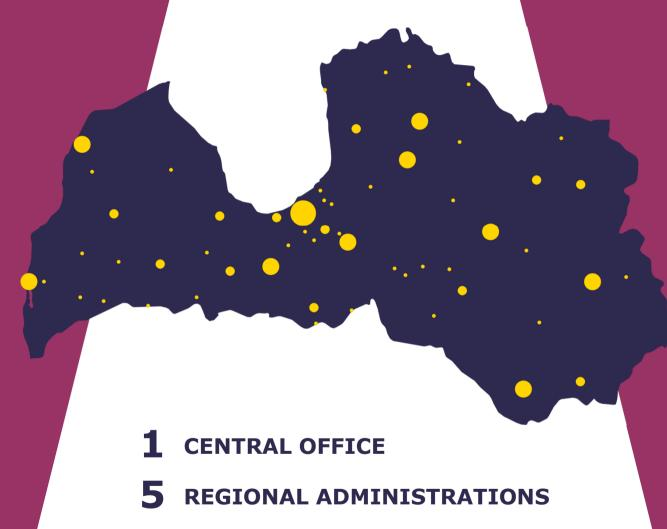
Area: 64 589 km<sup>2</sup>

Population: 1,86 million

Local municipalities: 43

State cities: 10

Coastline: 498 km



**18** CUSTOMER SERVICE CENTERS



The Cadastre
Information System



Real Estate Market Database



The State Address Register

# OPEN DATA SINCE 2022



Information System Of Restricted Territories



High-detail Topographic Information Central Database

### WHERE TO FIND OUR OPEN DATA?



#### **LATVIAN OPEN DATA PORTAL**

https://data.gov.lv/lv




### **INSPIRE GEOPORTAL**

https://inspire-geoportal.ec.europa.eu/



# OFFICIAL PORTAL FOR EUROPEAN DATA

https://data.europa.eu/lv



### **FEATURES OF THE OPEN DATA**



**REUSABLE** 



MACHINE READABLE



FREELY AVAILABLE WITHOUT REGISTRATION



**UPDATED** 



FREE OF CHARGE




**OPEN FORMAT FILES** 



Only **generally accessible data** are published in a form of open data!

# OPEN DATA OF THE STATE ADDRESS REGISTER



## DATA ON THE LATVIAN OPEN DATA PORTAL DATA GOV. LV

### **CURRENT TEXTUAL DATA**

in CSV format files here

### **HISTORICAL TEXTUAL DATA**

in CSV format files here

Data specification available **here** 

### **SPATIAL DATA**

in SHP format files **here** 

Data specification available **here** 



**Updated once a day** 

# DATA ON INSPIRE GEOPORTAL

INSPIRE-GEOPORTAL.EC.EUROPA.EU

Data is available in a form of a **WMS** web service (ensures receipt of a raster map image) and a **WFS** web service (provides data retrieval) Data corresponding to the theme of Annex I to the INSPIRE Directive <u>Addresses</u>

Data specification available **here** 

Data corresponding to the theme of Annex I to the INSPIRE Directive <u>Administrative units</u>

Data specification available **here** 



# OPEN DATA OF THE CADASTRE



# CADASTRE DATA ON THE LATVIAN OPEN DATA PORTAL DATA GOV. LV

### **TEXTUAL DATA**

in a form of XML files **here** 

Data specification available **here** 

#### **SPATIAL DATA**

in a form of SHP files **here** 

Data specification available **here** 



#### **UPDATES:**

Textual and spatial data in a form of SHP file – once a week

# CADASTRE DATA ON INSPIRE GEOPORTAL

INSPIRE-GEOPORTAL.EC.EUROPA.EU

Data is available in a form of a **WMS web** service (ensures receipt of a raster map image) and a **WFS web service** (provides data retrieval)

Data corresponding to the theme **CADASTRAL PLOTS** of Annex I to the INSPIRE Directive <u>Addresses</u>

Data specification available **here** 

Data corresponding to the theme **BUILDINGS** of Annex III to the INSPIRE Directive

Data specification available **here** 



#### **UPDATES:**

Textual and spatial data in a form of SHP file – once a week

# THE OPEN DATA OF THE REAL ESTATE MARKET DATABASE

DATA.GOV.LV

# REAL ESTATE MARKET OPEN DATA AND STATISTICS

CSV and XLS files here

Data specification available **here** 

- The specification contains information on real estate market data in CSV format in UTF-8 encoding;
- Data available in 10 compressed directories NITIS\_CSV\_[year].zip on transactions with real estate, including land, buildings and apartments

#### **UPDATES:**



- Information on market transactions once a month
- Average transaction prices and amount
   half-yearly (March, October)

# DATA ON THE VALID ZONING OF THE CADASTRAL VALUES\*

DATA.GOV.LV

# CADASTRAL VALUES, DEVELOPED FOR 4 GROUPS:

Rural real estate group,

**VALID ZONING OF THE** 

- · Residential building real estate group,
- · Industrial building real estate group,
- Commercial and public building real estate group.

SHP format files **here** 

Data specification available **here** 

\* was available before January 1, 2022 on different sources



**Updated once every 4 years** 

# THE OPENING OF OUR DATA MADE US STRONGER!





## OPENING OF OUR DATA WAS LIKE AN EXAM OF MATURITY FOR US BECAUSE:



We have data quality assistants – data enthusiasts now.



We have more valuable data than we thought before.



Our communication with users of our data is more open.



Opening of data made our team more cohesive.

## **EXPECTATIONS VS REALITY**

We will not be able to deal with the customer inquiries

### **REALITY**

We were afraid of several hundreds of questions, but in fact we got approx. 46 questions per quarter



50% of cases are consultations regarding the open data

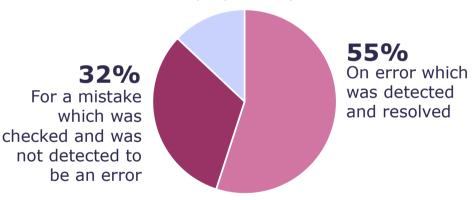
We will not be able to deal with all complaints regarding the data quality

### REALITY

Of all the messages received, 42% are error notifications of which:



For an error, the update of which must be proposed by the owner



The investment in data quality management was justified

We thought that opening our data would sharply reduce the demand for the data services

### **REALITY**



The demand for high valueadded data services increased by 10%



We no longer provide basic data services

We thought that opening our data would have a negative impact on our reputation

### REALITY



The society is more supportive than expected



Cooperation with the non-governmental sector is now stronger - we understand each other better

We will not know if and how the public uses our data

### **REALITY**

We have no control over data usage!



We know some socially active examples: Jana seta group/ dodies.lv, Openstreet map, Lursoft



data.gov.lv we are **TOP 10** with our Open data

# CONCLUDING OUR STORY AND MOVING TOWARDS OUR COMMITMENT:

We have 2 unopened datasets as seen before.

We are working on the necessary regulations in cooperation with the national security authorities to make them open.

# WE ARE NOTICED INTERNATIONALLY-Google IS INTERESTED IN USING OUR ADDRESS DATA!

## **OUR COMMITMENT**

WE WILL CONTINUE TO
PUBLISH NEW DATASETS AND
TO IMPROVE THE EXISTING
ONES





## TAKE A LOOK

www.vzd.gov.lv www.kadastrs.lv







# **ANY REMARKS?**