

Head Office News Victoria Persson Project Manager – Data Access and Integration

CONNECTING YOU TO MAPS, GEOSPATIAL AND LAND INFORMATION FOR EUROPE

#MAPSFOREUROPE

60+ $\stackrel{\circ}{\sim}$ **members** from the whole of geographical Europe

EUROGEOGRAPHICS ACTIVITIES

Well-established network for sharing knowledge, expertise and access to data



Sharing experiences and best practice



Representing our members interests



Fostering use and re-use of public sector geo-information

MAPS, CADASTRE, AND MORE

Our members provide data to help protect people, the planet and so much more



Environmental monitoring & management

 $\gamma \gamma$



Cleaner, safer, intelligent transport Real-time data for pandemic response



Emergency responses



Smarter, sustainable agriculture



Aerial survey

TRUST & RELIABILITY

eurogeographics

Our members empower society with trusted geospatial services



Trusted daily everywhere for secure ownership transactions, diligent policy elaboration and monitoring



Relied on by European institutions and UN, governments, businesses and citizens



Registered on the EU Transparency Register and bound by its code of conduct



Knowledge Exchange





Representing your interests



Legitimacy



Messaging



Partnering



Visibility



Voicing











Copyright © 2023 EuroGeographics



Data Access and Integration



Delivering Open Maps for Europe to support Open Data and Re-Use of Public Sector Information.



Providing data for policy making, monitoring and measurement.



Meeting current and future user requirements to keep official geospatial data relevant.





European Environment Agency



OME2

Digital Europe Programme Grant Agreement No 101100625

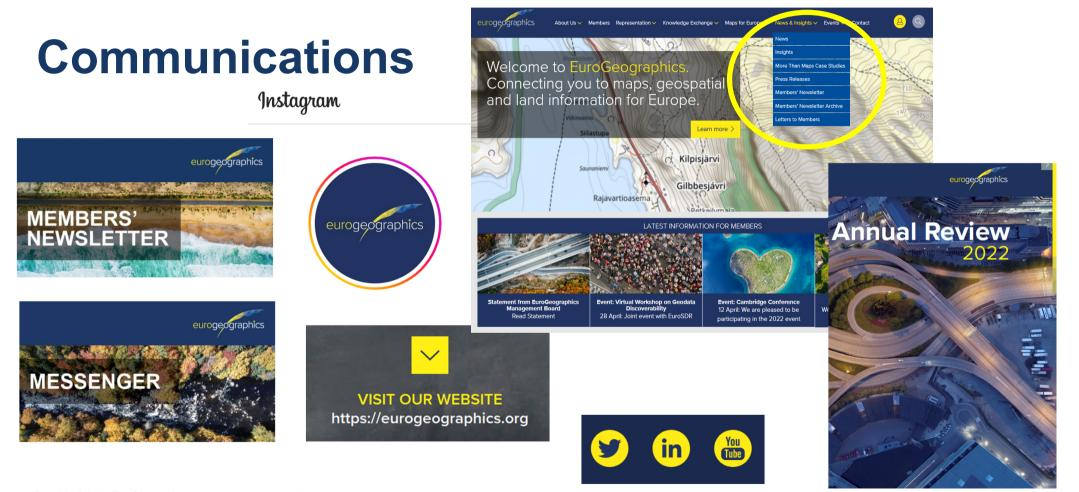


Co-funded by the European Union

Copyright © 2023 EuroGeographics









Your Association!



Copyright © 2022 EuroGeographics



General Assembly 2023 Statistics

- 110 attendees
- 89 member organisations from 35 countries
- 11 guest organisations:
- EuroSRD
- Open Data Institute
- ICA
- GeoNovum

- ConsultingWhere
- Eurostat
- European Environment Agency
- Frontex



- DG ECHO
- University of Tallin
- DG Connect





Your Management Board

Copyright © 2022 EuroGeographics www.eurogeographics.org



Your Head Office





Proud to be: The voice of European National Mapping, Cadastral & Land Registry Authorities

Copyright © 2022 EuroGeographics www.eurogeographics.org



OME2 A foundation for future pan-European high-value datasets

Victoria Persson Project Manager – Data Access and Integration EuroGeographics



Copyright © 2018 EuroGeographics www.eurogeographics.org

13



New Production Process for Topographic Data

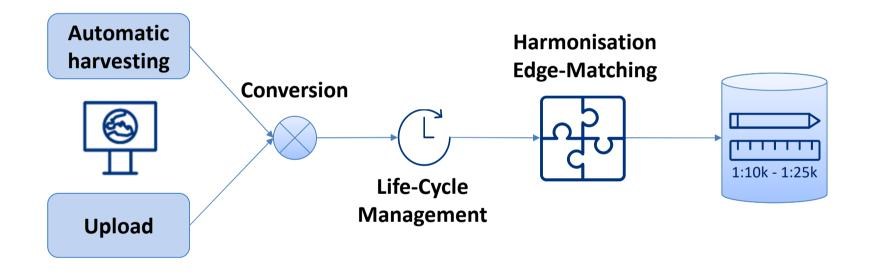


User requirements





New production process





Prototype

10 countries 3 themes



- Transport Networks
- Hydrography





OME Interface





Knowledge Exchange in OME2



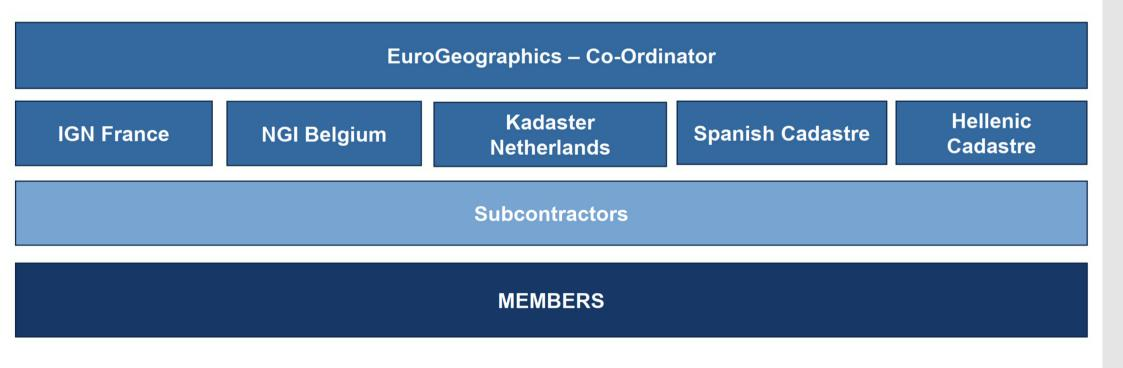
Supports technical development

TDKEN – 5 topic groups

Launch for papers – SDQ Workshop October



Consortium



Copyright © 2018 EuroGeographics www.eurogeographics.org



Thank you!

victoria.persson@eurogeographics.org linkedin.com/in/victoriapersson/

Copyright © 2018 EuroGeographics www.eurogeographics.org